





Friday 23<sup>rd</sup> February 2018

**Dear Parents and Caregivers** 

## Implementation of Enrolment Scheme at Koraunui School, Tawhai School and Tui Glen School

## PROPOSED ENROLMENT SCHEMES (X3)

In order to avoid the potential risk of overcrowding we have agreed with the Ministry of Education to implement enrolment schemes for Stokes Valley Schools. The Ministry has now approved our intention to commence the formal consultation process. This letter to you is part of the process.

Under an enrolment scheme, students who live within the home zone shall be entitled to enrol at their local school.

Please find attached the draft proposals for each enrolment scheme which includes a precise description of the home zone. This information can also be viewed on our school websites.

Before implementing the schemes, the boards are required to consult with our school community of the intended action. Therefore, we formally invite you to make comment regarding the proposed home zones.

Please send your response in writing, by email or post to your local school no later than 23<sup>rd</sup> March 2018.

We are happy to meet with you. Please just indicate if you would like this to happen.

Thank you.

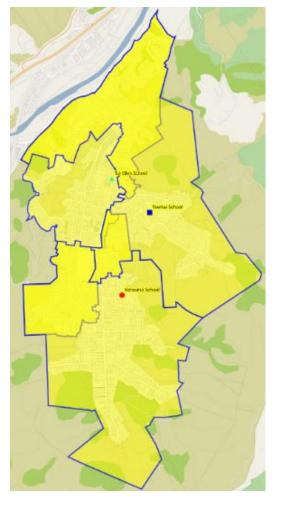
Dave Lamont, Principal Koraunui School Rachel Brinkley, Board Chairperson

Karen Poole, Principal Tawhai School Stuart Berkeley, Board Chairperson

Jessica Meates, Principal Tui Glen School Philomena Heka, Board Chairperson <u>principal@koraunui.school.nz</u> https://koraunui.school.nz/

principal@tawhai.school.nz
http://www.tawhai.school.nz/

principal@tuiglen.school.nz
http://www.tuiglen.school.nz/about-us



### **KORAUNUI SCHOOL (2100)**

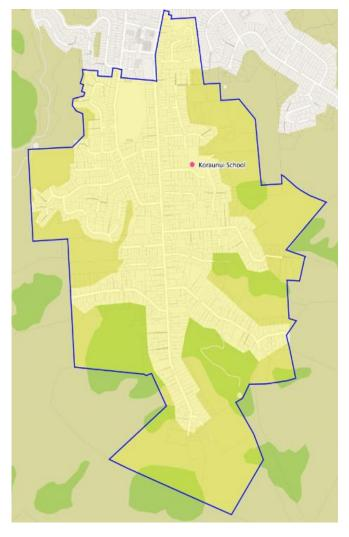
## **Home Zone**

Start Point: Stokes Valley Road 171
Stokes Valley Road address numbers on the left side from and including 171 to 545 (odd) are in zone.

 Unless specified, all addresses on roads and streets off this section of Stokes Valley Road are in zone including Speldhurst Gove, Morrison Grove, Milton Street, Montgomery Street, Kennedy Grove, Kairimu Street, Akepiro Grove, Tanekaha Street, Manuka Street, Zeala Grove, Dalton Grove, Kamahi Street and Rakau Grove.

# Stokes Valley Road address numbers on the right side from and including 236 to 576 (even) are in zone.

 Unless specified, all addresses on roads and streets off this section of Stokes Valley Road are in zone including Chittick Street, Walker Grove, George Street address numbers from and including 230 to 410, Logie Street address number 1 only, Bird Grove, Speedy Street, Hanson Grove, Wainhouse Street, Rintoul Grove, Delaney Drive, Shackleton Grove, August Street, Amundsen Grove, Thomson Grove, Korau Grove, Poppy Watts Grove and Raukawa Street.



### **TAWHAI SCHOOL (3036)**

### **Home Zone**

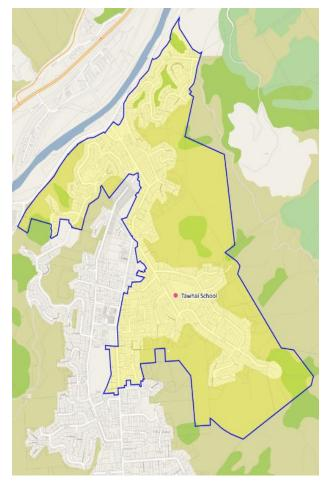
Start Point: Stokes Valley Entrance at the roundabout of 222 Eastern Hutt Road and 1 Stokes Valley Road (Eastern Hutt Road addresses north of this roundabout are in zone including 222 – 236). The northern boundary runs east along Stokes Valley Road to the intersection with James Grove.

All streets and roads to the north of this boundary line are in zone including all addresses in Wagon Road, Thomas Street, Lord Street, Kinglsey Street, Manor Drive, Robson Street, McManaway Grove, Castle Crescent, John Street and James Grove.

Holborn Drive address numbers from and including 4 to 156 (right) and then 1 to 141 (left) are in zone. Holborn Drive address numbers and side streets beyond 156 (right) and 141 (left) are not in zone. Harold Grove, Claphman Grove, Greenwich Drive and Whitechapel Grove are in zone (all off Holborn Drive).

George Street and all roads and streets off it are not in zone.

Turning south east along Stokes Valley Road, all addresses to the east of this boundary line are in zone including Takanini Grove, Mokopuna Grove and Glen Road.



All streets and roads off Glen Road are in zone including Horoeka Street, Lowry Crescent, Lowry Heights, Maru Street Tawhai Street, Aratika Grove, Ngahere Street, Pohue Grove, Toatoa Way, Kereru Grove, Kopara Grove and Hawthorn Crescent.

Stokes Valley Road address numbers on the left side from and including 1 to 127 and then 171- 269 (odd) are in zone.

Stokes Valley Road address numbers on the right side from and including 2 to 106 and then 236-302 (even) are in zone. All other Stokes Valley Road addresses are out of zone.

Streets and roads to the east of Stokes Valley Road that are in zone include Morrison Grove, Speldhurst Gove, Milton Street and Montgomery Street from and including 1-41 (odd) and 2-40 (even).

Eastern Hutt Road addresses from and including 188 to 236 are in zone.

### **TUI GLEN SCHOOL (3051)**

### **Home Zone**

Start Point: Stokes Valley Entrance at the roundabout of 222 Eastern Hutt Road and 1 Stokes Valley Road. (Eastern Hutt Road addresses from and including 188 to 236 are in zone.)

The northern boundary runs east along Stokes Valley Road to the intersection with James Grove. All streets and roads to the north of this boundary line are in zone including all addresses in Wagon Road, Thomas Street, Lord Street, Kinglsey Street, Manor Drive, Robson Street, McManaway Grove, Castle Crescent, John Street and James Grove.

The western boundary encompasses all of Holborn Drive and all streets and roads off it including Harold Grove, Clapman Grove, Greenwich Grove, Whitechapel Grove and Aldersgate Grove.

All of George Street (off Holdborn Drive) is in zone. Streets and roads off George Street that are in zone includes Tiroiti Grove, Bogle Grove, Waipuna Grove, Rawhiti Street, Bowers Street, Oates Street, Evans Street, Logie Street, Gribble Grove, Shaftsbury Grove, Fenchurch Grove, Young Grove, Speedie Street, Bird Grove, Rintoul Grove, Hanson Grove, Wainhouse Street, Delaney Drive, Thomson Grove, August Street, Amundsen Grove and Shackleton Grove, Chittick Street and Walker Grove.

From the northern boundary at the intersection of Stokes Valley Road and James Road, the eastern boundary runs along Stokes Valley Road up to and including 229D (left), and up to and including 222 (right).



All other Stokes Valley Road address numbers beyond 229D (left) and 222 (right) are out of zone.

Streets off Stokes Valley Road including Richard Grove, Takanini Grove, Mokopuna Grove and Kapuranga Grove are in zone. Glen Road address numbers from and including 1 to 34a only, are in zone. Glen Road address numbers beyond 34a and all streets and roads off Glen Road are out of zone.

Streets that run east off Stokes Valley Road including Hawthorn Crescent, Morrison Grove and Speldhurst Grove are not in zone.